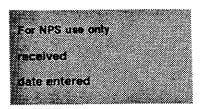
United States Department of the Interior Heritage Conservation and Recreation Service

National Register of Historic Places Inventory—Nomination Form

1. Nam	е		100	
nistoric	Dahlonega Comm	ercial Historic Distric	et	
and/or common				
2. Loca	tion			
E. LUCA	tion			
treet & number	See Continu	uation Sheet	N/	A not for publication
ity, town	Dahlonega	N/A vicinity of	congressional district	
tate	Georgia	code 013 county	Lumpkin	code 187
3. Clas	sification			
Category x district building(s) structure site object	Ownership public private both Public Acquisition	Status X Occupied unoccupied work in progress Accessible X yes: restricted	Present Use agricultureX commercial educational entertainment government	museum park private residence religious scientific
	er of Prop	yes: unrestricted no	industrial military	transportation other:
ame	er of Prop	ed yes: unrestricted no	military	and the second s
ame treet & number	er of Prop	yes: unrestricted no	military	and the second s
ame treet & number ity, town	er of Prop	yes: unrestricted no Derty ship (less than fifty p	military roperty owners).	and the second s
ame treet & number ity, town	er of Prop	edyes: unrestricted no Derty ship (less than fifty p	military roperty owners).	and the second s
ame treet & number ity, town Loca ourthouse, regis	er of Prop	yes: unrestricted no perty ship (less than fifty p vicinity of egal Description	military roperty owners). state	and the second s
ame treet & number ity, town Loca ourthouse, regis treet & number	er of Prop	yes: unrestricted no perty ship (less than fifty percent) vicinity of egal Description Superior Court	military roperty owners). state	and the second s
ame treet & number ity, town Loca ourthouse, regis treet & number ity, town	er of Prop Multiple owners tion of Le try of deeds, etc. Dahlonega	yes: unrestricted no perty ship (less than fifty p vicinity of egal Description Superior Court Lumpkin County Courth	military roperty owners). state On ouse state	other:
ame treet & number ity, town Loca ourthouse, regis treet & number ity, town Repr Historic	er of Prop Multiple owners Ition of Le try of deeds, etc. Dahlonega esentation Structures Fiel	yes: unrestricted no perty ship (less than fifty p vicinity of egal Description Superior Court Lumpkin County Courth on in Existing	military roperty owners). state On ouse state	Georgia ontinuation sheet
ame treet & number ity, town Loca ourthouse, regis treet & number ity, town Repr Historic	er of Prop Multiple owners tion of Le try of deeds, etc. Dahlonega	yes: unrestricted no perty ship (less than fifty p vicinity of egal Description Superior Court Lumpkin County Courth on in Existing	military roperty owners). state on ouse state Surveys See c	Georgia ontinuation sheet
treet & number ity, town Loca ourthouse, regis treet & number ity, town Repr Historic Lumpkin C	er of Prop Multiple owners tion of Le try of deeds, etc. Dahlonega esentatic Structures Fiel ounty, Georgia	yes: unrestricted no perty ship (less than fifty p vicinity of egal Description Superior Court Lumpkin County Courth on in Existing	military property owners). state on ouse state Surveys See comperty been determined electrical xstate	Georgia ontinuation sheet egible?yes _X

United States Department of the Interior National Park Service

National Register of Historic Places Inventory—Nomination Form



Continuation sheet Location & Representation in Item number 2 and 6

Page ²

Existing Surveys

#2 Location

The Dahlonega Commercial Historic District, located in Dahlonega, Lumpkin County, Georgia, is an area which includes the old county courthouse and the surrounding historic commercial buildings on the public square.

#6 Representation in Existing Surveys

The old Lumpkin County Courthouse was listed in the National Register on August 26, 1971 as the Dahlonega Courthouse Gold Museum.

7. Description

_
_

Describe the present and original (if known) physical appearance

The Dahlonega Commercial Historic District encompasses the contiguous historic commercial and civic buildings in downtown Dahlonega. The district is situated on a low, irregular rise of ground at the center of Dahlonega's circular city limits. Central to the district is the public square, upon which stands the old Federal style county courthouse dating from 1836 or 1838 (now the Gold Museum). City streets, arranged in a rigid gridiron pattern, bisect the square on two sides and enter at right angles at its four corners. Lots along these streets, and around the public square, are rectangular in shape and relatively small in size. Buildings on these lots consist of one or two story wood-framed or brick-masonry structures, densely grouped within the district. The majority of these buildings are commercial and were designed originally as stores, banks, offices and a hotel. Many of the two-story structures historically and presently contained living space on the second floors. The wood-framed structures are freestanding, while most of the brick buildings share party walls. All observe a common setback from the street. The historic buildings around the square date from the mid-nineteenth through the early-twentieth century. Styles of architecture represented in the district include Federal, Italianate, vernacular Second Empire, Victorian Eclectic, and vernacular commercial. Principal exterior building materials are brick and wood; concrete block is used in a few instances. Many of the wood frame structures have full front two-story porches. Most brick structures have flat roofs and prominent cornices. Interiors in the district are finished with wood, plaster and pressed metal. Several non-historic commercial buildings are located in and around the district, and several front facades and storefronts in the district have been remodeled.

Boundary

The boundary of the Dahlonega Commercial Historic District is described by a heavy black line on the attached maps. It circumscribes the contiguous historic commercial and civic properties of downtown Dahlonega. To the southwest and southeast, new commercial development separates the district from residential areas. To the northeast new commercial development along Main Street is flanked by residential development. To the northwest is a residential area.

Significance

Period prehistoric 1400–1499 1500–1599 1600–1699 1700–1799 1800–1899 1900–	Areas of Significance—C archeology-prehistoric archeology-historic agriculture architecture art commerce communications		ing landscape architectur law literature military music	re religion science sculpture social/ humanitarian theater transportation other (specify)
Specific dates	mid 1800s through	Builder/Architect	Multiple	
Statement of S	ignificance (in one paragr	aph)	y the same of the same	

The Dahlonega Commercial Historic District is historically significant in the areas of exploration and settlement, community planning and development, architecture, commerce, and politics and government. The district is the historic commercial and civic center of Dahlonega and Lumpkin County. It meets National Register criteria A, B, and C.

Exploration and Settlement and Community Planning the water of the freeze and Development of the teather than the comment of the same and the comment of the same and the comment of the same and the comment of the comment ned two and throad and Back or the

In terms of exploration and settlement and community planning and development, the district is significant for its city plan, including the central public square and gridiron streets, which represents a typical approach to founding new county seats in unsettled parts of the state during the late eighteenth and early nineteenth centuries. In 1833 Dahlonega was surveyed and laid out in an area of dense forest to be the county seat of newly created (1832) Lumpkin County. The establishment of the town followed five years after the discovery of gold in the region and a huge influx of miners into the area. Dahlonega's early nineteenth century plan serves as a framework for more than a century of continuous commercial and civic development in downtown Dahlonega.

Architecture

In terms of architecture, the district is significant for its variety of nineteenth and early twentieth century commercial and civic buildings that represents prevailing historic design principles and construction practices. Popular styles such as Italianate, vernacular Second Empire, Victorian Gothic, and vernacular Commercial are well represented. The use of brick, both structural Ly and decoratively, in many of the buildings is characteristic of late nineteenth and early twentieth century commercial architecture in Georgia. The presence of a number of historic woodframed commercial buildings, also dating from the late nineteenth and early twentieth centuries, gives special significance to the district, since so few have survived in other towns in the state. Highlighting the district's architectural significance is the old Lumpkin County Courthouse (Gold Museum), one of the oldest courthouses in Georgia, and a fine example of vernacular Federal-style design.

In addition to these architectural qualities, the district is also significant because of its concentration of historic commercial buildings arranged according to a rectilinear pattern which creates a district historic downtown environment around the courthouse. This effect is enhanced by the relatively uniform scale and massing of the buildings, compatible ornamentation, and the regular siting of the buildings and the public square.

2

United States Department of the InteriorNational Park Service

National Register of Historic Places Inventory—Nomination Form

For NPS use only received

Bate sintered

Continuation sheet

Significance

Item number

8

Page

Commerce

In terms of <u>commerce</u>, the district is significant as the historic commercial center of Dahlonega and Lumpkin County since 1833. Established to meet the commercial and civic needs of one of the nation's first gold rushes, it subsequently served the needs of a county seat involved with agriculture, education, trade, recreation, and government. Such day-to-day commerce as retailing, banking, professional services, hotel accommodations, and entertainment took place in the district. A number of its commercial structures with first floor stores or offices and second floor living quarters reflect a common nineteenth century practice of "living above the store."

Politics and Government

In terms of politics and government, the district is significant as the historic seat of county government in Lumpkin County. The old Lumpkin County Courthouse (now the Gold Museum), which stands at the very center of the district, served as the county courthouse from its construction in 1836 or 1838 until 1965.

9. Major Bibliographical References

See Continuation Sheet.

10. Geographical Data		
creage of nominated property Approximately 5	acres	
uadrangle nameDahlonega, Georgia		Quadrangle scale 1:24000
MT References		
1935 - امام طاع ما مام ما حادث ما ما با عادل	2. B情行性21	2 6 0 5 0 3 8 2 5 1 8 0
1 7 2 2 5 9 1 0 3 β 2 5 0 8 0 Zone Easting Northing	Zone East	ng Northing
1 ₁ 7 2 2 ₁ 6 1 ₁ 7 ₁ 0 3 ₁ 8 2 ₁ 5 0 ₁ 6 ₁ 0	D 1 7 2 2	6040 3824940
	FLL LL	<u> </u>
	H	100 435,450
erbal boundary description and justification	gC.	mage Parks 1 1977
The boundary is described by a heavy black	: line on the en	closed property/sketch map
and is justified in Section 7. 100	4 · L	and the second
	ing state or county	houndaries
ist all states and counties for properties overlapp	_	_
tate N/A code	county	code
tate code	county	code
A Francisco Business de Bus		
1. Form Prepared By	••	818
ame/title Carolyn Brooks, National Registe	er Researcher	
Historic Preservation Section		- 1- 1000
rganization Georgia Dept. of Natural Resour	ces date	Jan. 17, 1983
treet & number 270 Washington Street, S. W.	telepho	ne 404-656-2840
ity or town Atlanta	state	Georgia 30334
2. State Historic Preser	vation Of	icer Certification
2. State Historic Preser	Vation On	icei Gertification
he evaluated significance of this property within the state	e is:	
national X_state	local	
as the designated State Historic Preservation Officer for t		reservation Act of 1966 (Public Law 89
:cs) ι hereby nominate this property for inclusion in the N	lational Register and c	ertily that it has been evaluated
according to the criteria and procedures set forth by the H	eritage Conservation	and Recreation Service.
State Historic Preservation Officer signature	. hll O	Lyon
Elizab	Ath A. Lyon	
tte State Historic Preservation Offic	er	date Jan. 17, 1983
For HCRS use only	2.20%	
A hereby carth, that this property a included of the	rational Register 🔠	
Coper : And Malicial Region		
American Company of the Company of t		

United States Department of the Interior National Park Service

National Register of Historic Places Inventory—Nomination Form

For NPS use only received

date entered

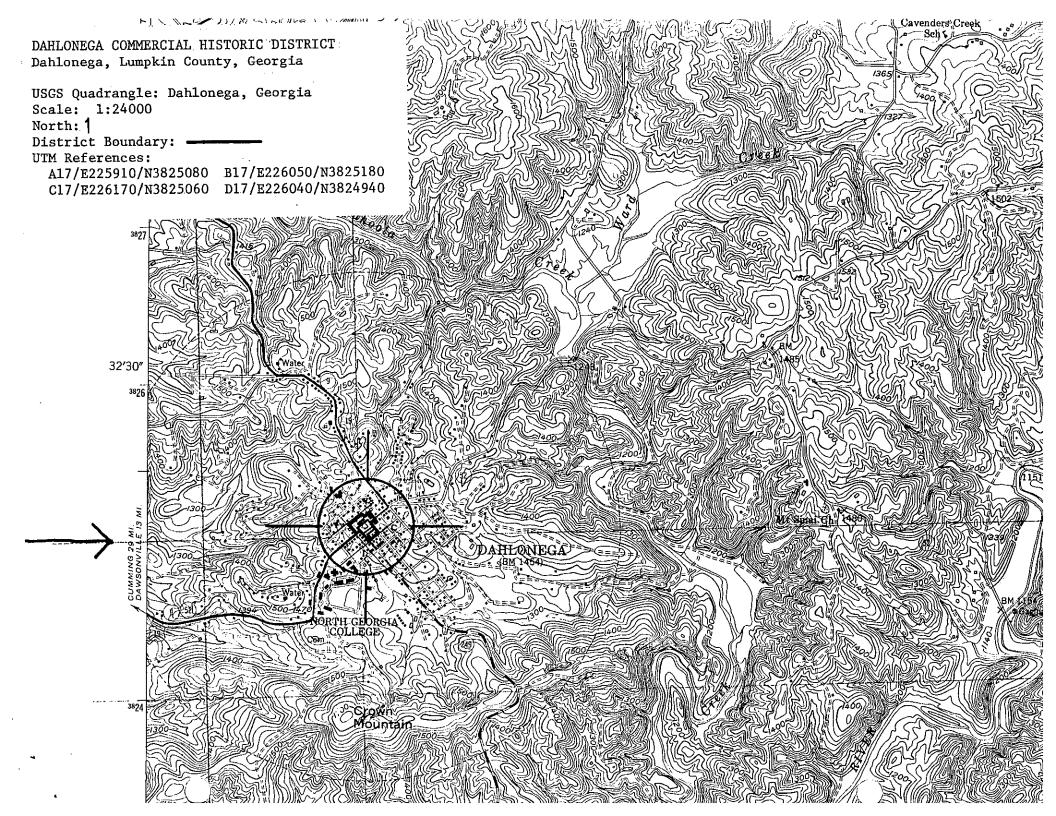
Continuation sheet

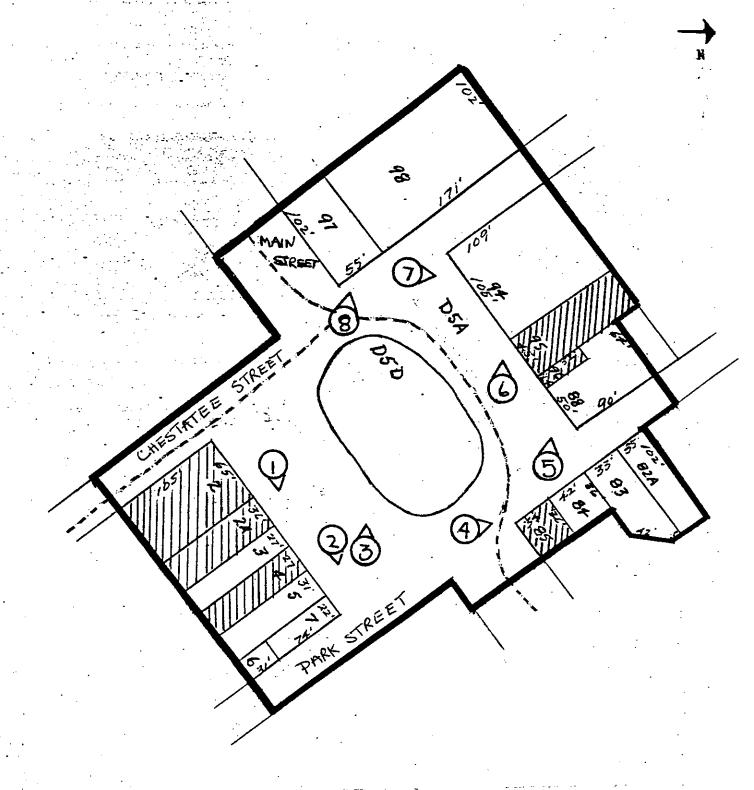
Bibliographical References Item number 9

Page 2

Jaeger, Dale. "Historic District Information Form. Dahlonega Commercial Historic District." Second Draft: June, 1982. On file, Historic Preservation Section, Georgia Department of Natural Resources, Atlanta.

"Public Square Historical District, Dahlonega, Georgia: A Survey of Properties" 1982. On file, Historic Preservation Section, Georgia Department of Natural Resources, Atlanta.





DAHLONEGA COMMERCIAL HISTORIC DISTRICT

Dahlonega, Lumpkin County, Georgia

SKETCH MAP

Source: Traced from County Tax Maps D5A & D5D
North:
Boundary of Historic District:
Tax Map Boundaries: — — — —

Non-historic property:

Photograph and direction of view:



Natural Resources Date: July, 1982.

Description:

(1 of 8): Southeast side of Public Square; photographer facing east.



Natural Resources Date: July, 1982.

Description:

(2 of 8): Southeast side of Public Square; photographer facing east.



Natural Resources Date: July, 1982.

Description:

(3 of 8): Old Lumpkin County Courthouse (Gold Museum); photographer facing

west.



Natural Resources Date: July, 1982.

Description:

(4 of 8): Northeast side of Public

Square along North Park Street, photographer

facing north.



Date: July, 1982. Description:

(5 of 8): Northwest side of Public

Square; photographer facing west.



Natural Resources Date: July, 1982.

Description:

(6 of 8): Northwest side of Public Square, Hall House in foreground;

photographer facing west.



Natural Resources Date: July, 1982.

Description:

(7 of 8): Northwest side of Public Square, Hall's Block in foreground; photographer facing north.



Natural Resources Date: July, 1982.

Description:

(8 of 8): Southwest side of Public Square along North Chestatee Street showing Lipscomb Drug Store & Jones House; photographer facing west.